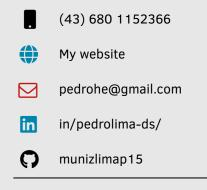


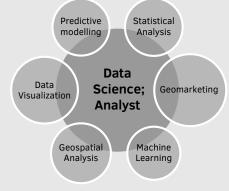
Pedro Henrique Muniz Lima, PhD, MSC

Data Analyst / Scientist

Local: Vienna, Austria. Nationality: Brazilian.

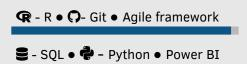
VISA: Daueraufenthalt - EU.





Programming

Geospatial tools (ArcGIS Pro; Qgis)



Languages

Portuguese (Native)

English (C1)

German (B1)

Relevant Professional experiences

2021 - 2023 Researcher; Principal Investigator (PI) **D** University of Vienna

- Researcher within the MoNOE project at the University of Vienna (Department of Geography and Regional Research), and in cooperation with the *Land Niederösterreich*.
- Main activities include: Handling and integrating a landslide database. Predictive modeling using statistical algorithms.
- Re-evaluation of old prediction model quality. Exploratory data analysis, reporting, prediction and validation of new predictions.

R Python ArcGIS Pro QGIS Git LATEX

2019 - 2021 Data Scientist (); GIS

Ubiq

- Led spatial-temporal model development for mobility demand prediction, enhancing services in cities like Berlin and Dubai.
- Managed and optimized data pipelines and algorithms for shared mobility fleets. Proficiency in data engineering and preparation.
- Conducted data analysis and visualization for client reports and presentations. Storytelling and impact assessment (KPI).
- Deliver ready-to-go model to the back-end team for deployment.
- Core Competencies: Advanced data analysis, exploratory data analysis, predictive modeling, geospatial data analysis, data visualization, and communication.
 - R SQL FME QGIS Git LATEX
- 2013 2013 Environmental and GIS analyst Terranova Projetos ambientais ArcGIS MS Office Field survey EXCEL

Relevant education and training

2015 - 2022 PhD in Physical Geography

Universität Wien

- Used multiple statistical and machine learning algorithms to spatially predict natural hazard phenomena (landslides) in varied study sites.
- Design methodological frameworks aiming to better cope with insufficient input datasets (e.g., bias, positional inaccuracy).
- Participation in varied number of scientific conferences, including presentation and debate of modelling outcomes.
- Production of varied research items.

R ArcGIS Pro QGIS LATEX Git

2013 - 2015 MsC in Physical Geography 🏛

Ô

ക്ക

ArcGIS QGIS EXCEL

<u>UFRJ</u>

盦

, Jİ

Varied certifications; courses

Linux and First Steps on the VSC-3 Cluster Microsoft Power BI Data Analyst Introduction to R R - Advanced Introduction to Python International Summer School on Geospatial Data Science Using R

Other interests

Summer • Surf • Landscapes • Outdoor activities • Snowboard • Travel • Maps • Houseplants • Coffee • Bike • Watersports